

Today's Meeting

- Update since summer meetings
- Presentation of preliminary prioritized projects
- Rankings
- Next steps



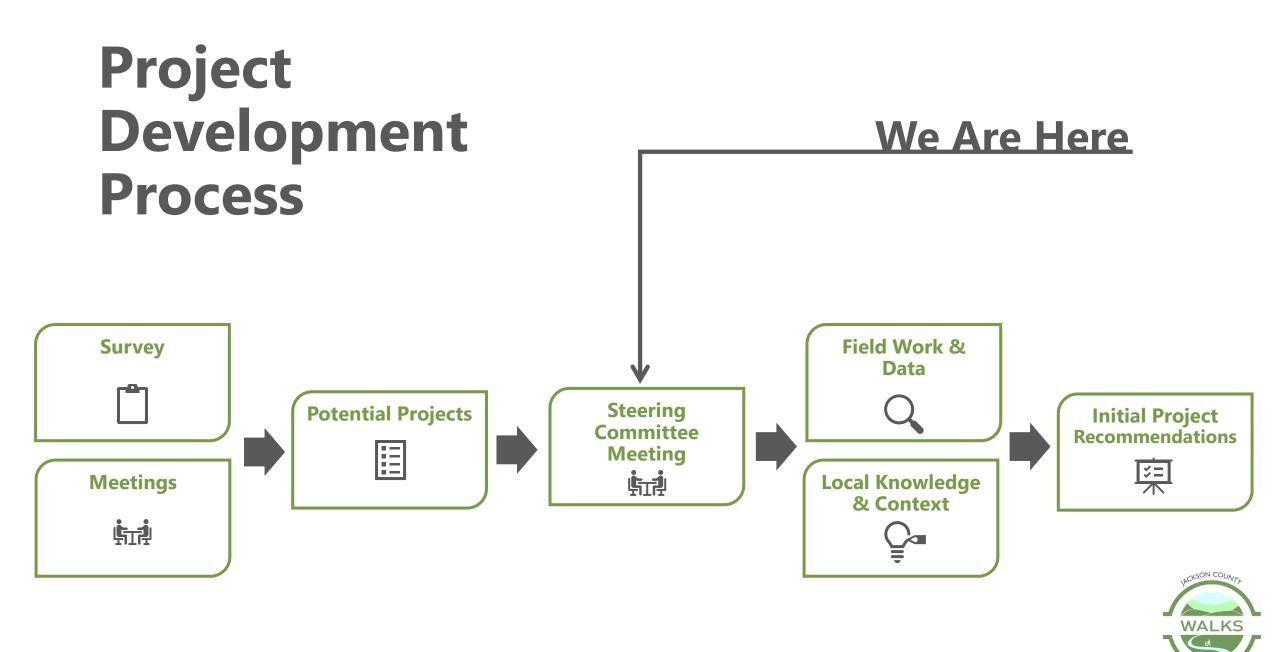


What's New

- Survey response deep dive 1,015 participants 23,794 responses 810 comments
- Focus Group meetings
- Initial project development







By the Numbers

0

First Round

140 plan projects53 community lines457 location specific comments



Remove Duplicates

120 projects



Prioritization/Grouping

47 projects



Today's Ask

- 1. Review projects
- 2. Provide scoring based on Plan goals
- 3. Prioritize projects by region









Improve safety for all



Create a prioritized list of projects



Prioritize connections of schools and colleges



Promote inclusiveness and equity



Provide opportunities for physical activity and improved health



Facility Types

EXAMPLE Multi-Use Sidepath



Source: Ped Bike Images

EXAMPLE Sidewalk





Detached Sidewalk



Attached Sidewalk

Pedestrian Access Route (PAR)

EXAMPLE Off-Road Greenway



EXAMPLE Natural Surface Trail









Senior Services Center Sidewalk

Legend

- Greenway
- Multi-Use Sidepath
- Natural Surface Trail
- Needs Further Study
- **—** Sidewalk
- Non-Priority Projects
- Point of Interest
- Public Schools

0.07

Miles


Ν



Keep in Mind

- Project source varies
- Map lines are approximate
- Next step: feasibility & site visits
- Not included: programmed/funded projects
- Not (yet) prioritizing crossing needs







Mentimeter Voting

OPEN A NEW BROWSER WINDOW –or– USE YOUR SMARTPHONE

Go to: <u>https://www.menti.com/ee4bpni8yu</u>

Or scan with your phone now:

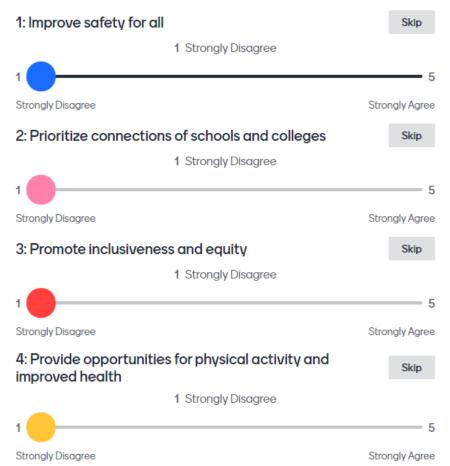


If you need a voting code: 60 92 18 0





Campus Sidewalk Gaps: Central and Forest Hills Rd



Using Mentimeter

- Click or tap the map to view larger
- Four questions to answer for each project
- Ranking projects in each region
- 47 projects total = ~1 minute each!
- You can leave an answer blank

